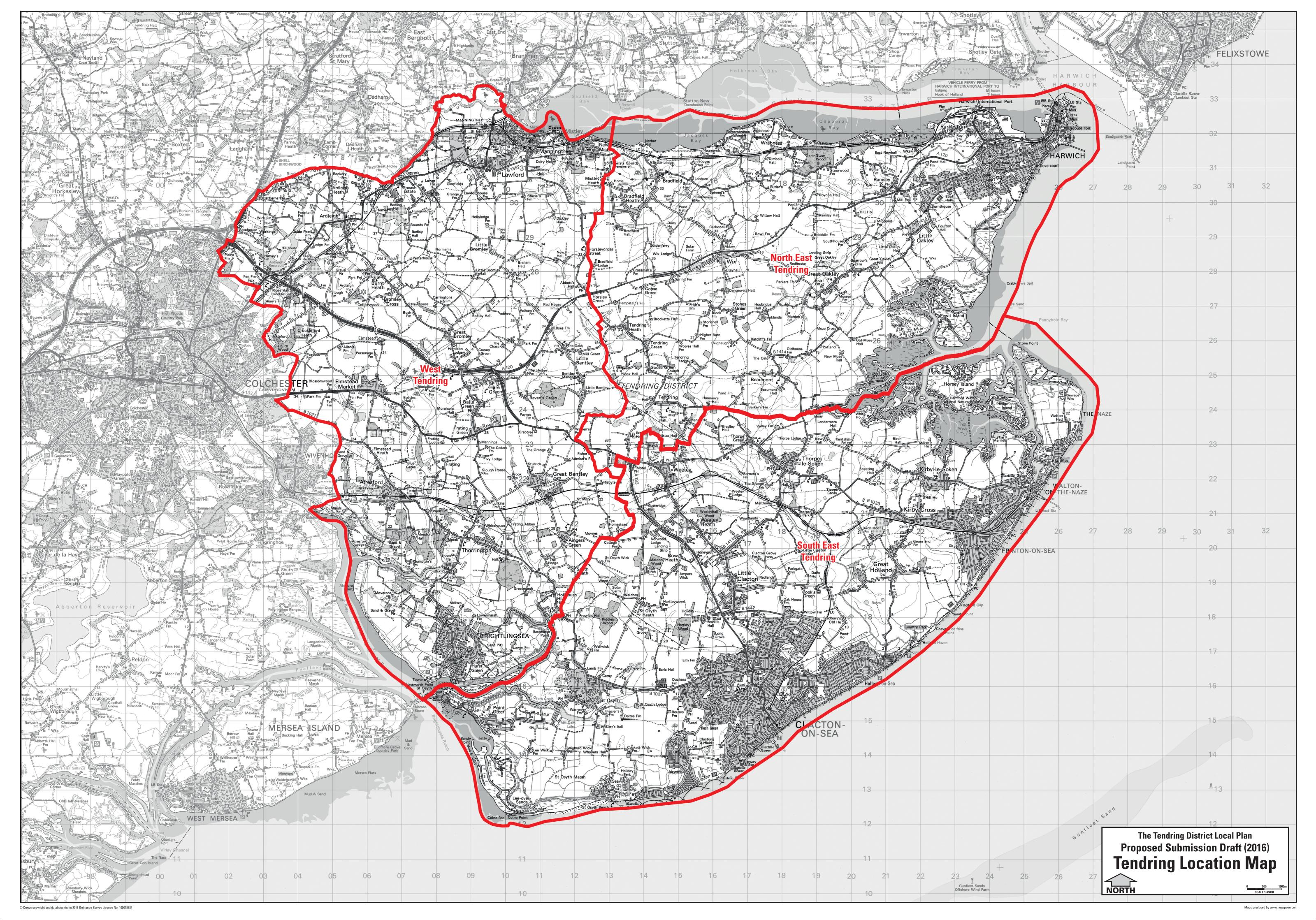
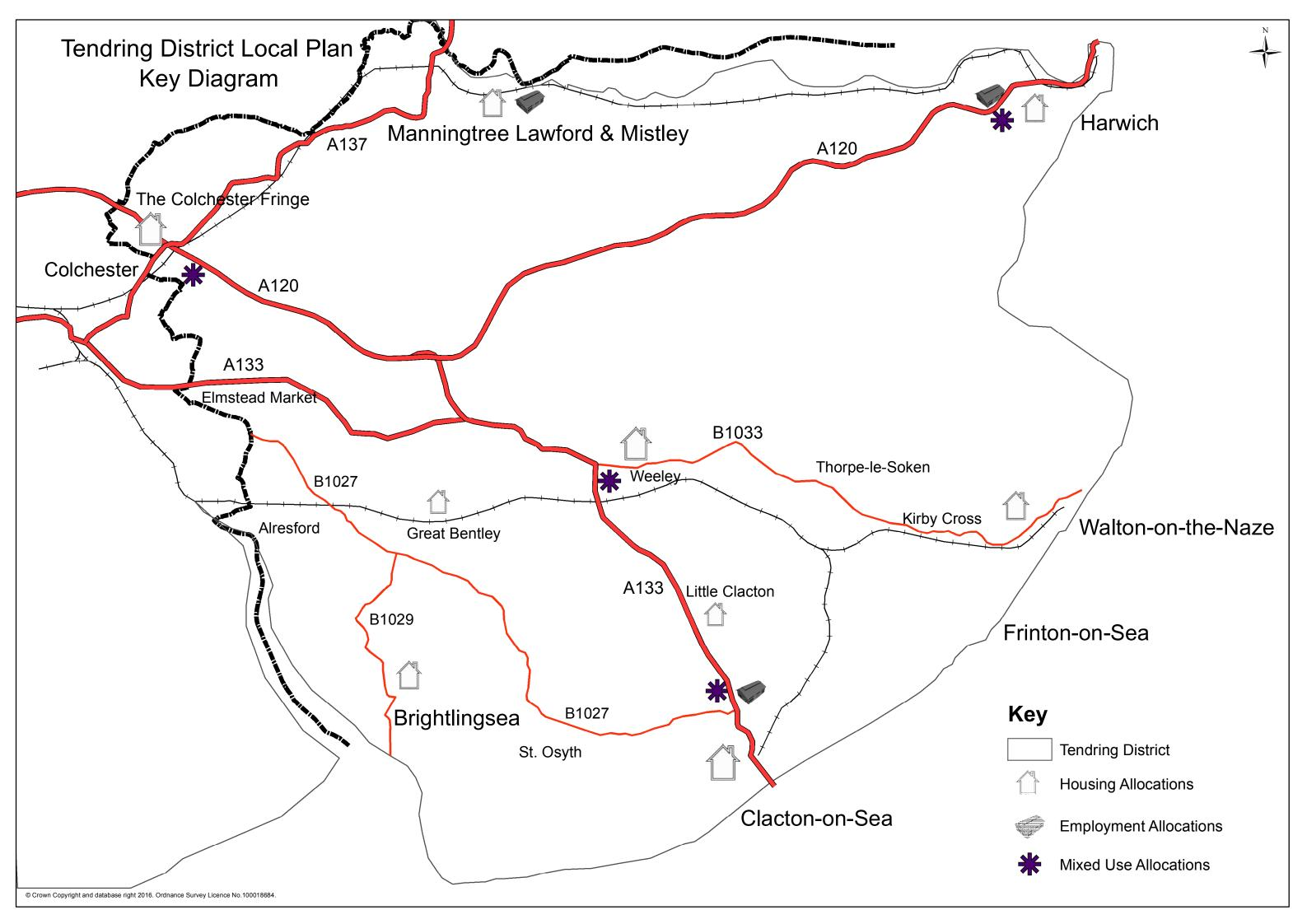

CYANMAGENTAYELLOWBLACK



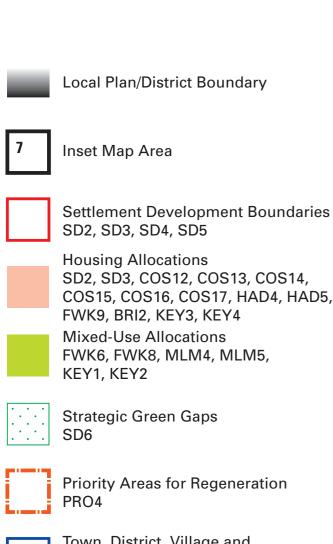


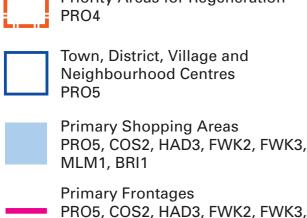
CYANMAGENTAYELLOWBLACK

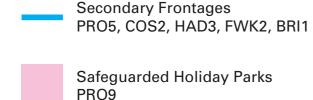


The Tendring District Local Plan **Proposed Submission Draft (2016)**

Policies Maps Key







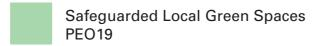
MLM1, BRI1

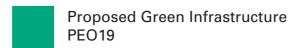


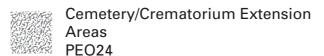


Bathside Bay



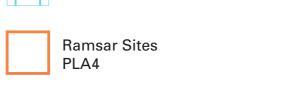




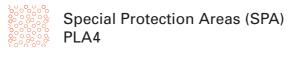






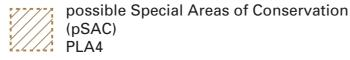


PLA2





Special Areas of Conservation (SAC)
PLA4

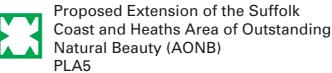












Conservation Areas PLA6, PLA7
PLAG, PLA7

	Scheduled Monuments
X	PLA6

Historic Parks/Gardens
PLA6

Ancient Woodland
PLA6

Protected Lanes
PLA6

////	Martello Bay Watersports Area,
	Martello Bay Watersports Area, Clacton COS11
	COS11

птт	Key Opportunity Development Site
	Key Opportunity Development Site COS3, COS4, COS5, COS6, COS7, COS8, COS9
шшш	COS8, COS9

Areas of Special Character
COS18, FWK5











	Safeguarding of Civil Technical Site
	COL19





_	
	· · · · · · · · · · · · · · · · · · ·
	Proposed Strategic Road Link
	Troposod Otratogio Hoda Eirik
	-

	Broad Area for Mixed Use
--	--------------------------



*The Flood Zone shown on the Policies Map and Policies Map Insets should only be used as a guide. The Environment Agency Flood Risk Maps should always be used for the latest flood risk information and to distinguish between Flood Zones 2 and 3.

It is important that the Policies Map, Policies Map Insets and Key are read in conjunction with the Written Statement.

